



TEL 510.836.5400 URL lowneyarch.com 360 seventeenth street | suite 200 | oakland, california 94612

PROJECT NAME

500 Kirkham

PANORAMIC INTERESTS

500 KIRKHAM ST, OAKLAND, CA

ARCHITECT

CONSULTANT

CONSULTANT STAMP

DATE ISSUES & REVISIONS BY
04/25/2018 DRC SUBMTTAL NG

PROJECT TRUE NORTH


DRAWN BY:
PROJECT NUMBER:
SHEET ISSUE DATE:
SHEET TITLE:

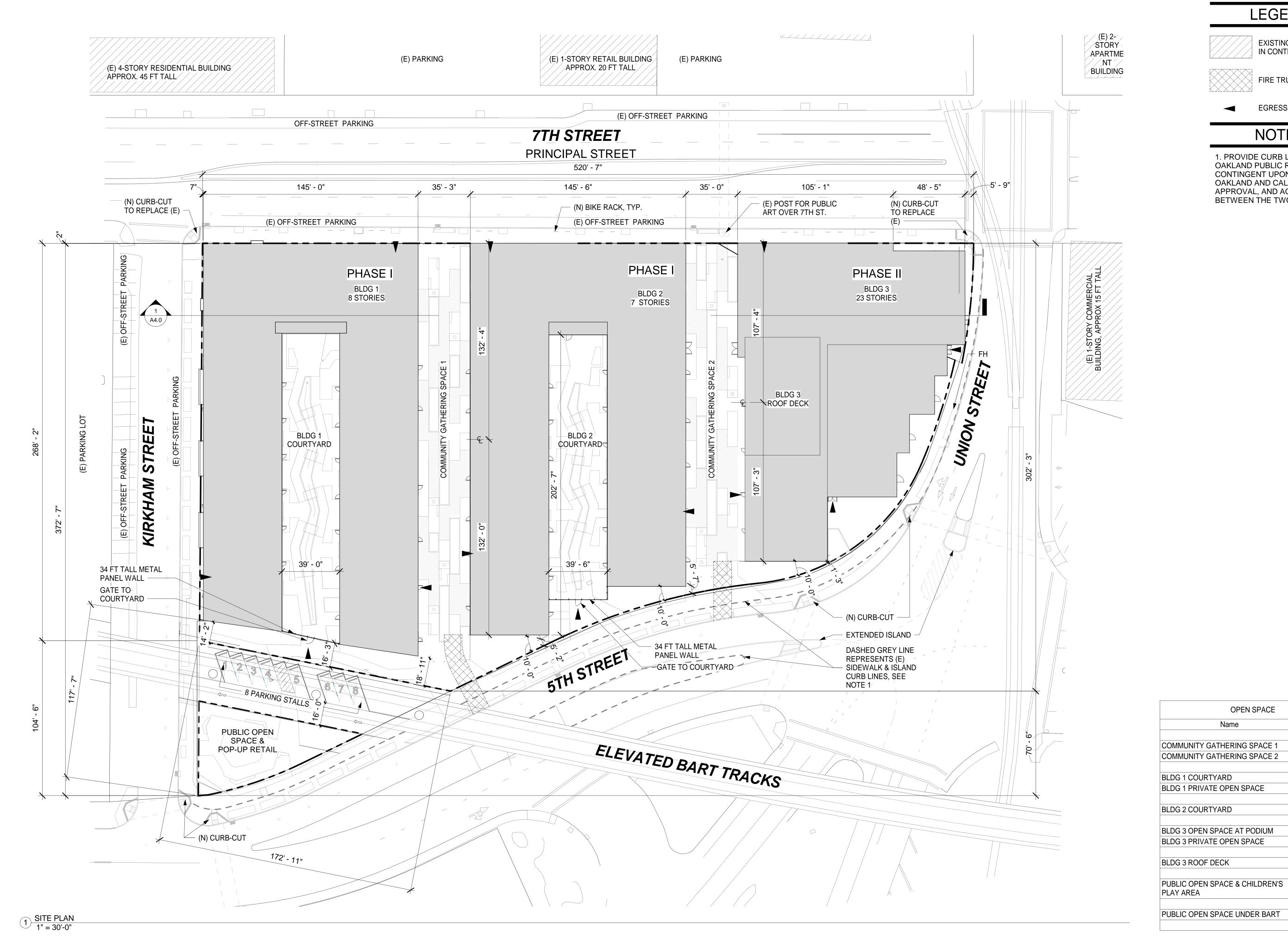
COURTYARD SCREEN WALL

SHEET NUMBER

G0.7.2







LEGEND

EXISTING BUILDING NOT IN CONTRACT



FIRE TRUCK ACCESS



EGRESS DOOR

NOTES

OPEN SPACE

Area

10,668 SF

8,975 SF

8,028 SF

218 SF

7,074 SF

5,761 SF

5,894 SF

3,997 SF

3,792 SF

1,611 SF

56,018 SF

Name

1. PROVIDE CURB LINE EXTENDING OAKLAND PUBLIC RIGHT OF WAY, CONTINGENT UPON CITY OF OAKLAND AND CALTRAINS APPROVAL, AND AGREEMENT BETWEEN THE TWO PARTIES.

TEL 510.836.5400 URL lowneyarch.com

360 seventeenth street | suite 200 | oakland, california 94612

PROJECT NAME

500 Kirkham

PANORAMIC **INTERESTS**

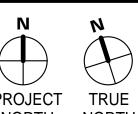
500 KIRKHAM ST, OAKLAND, CA

ARCHITECT

CONSULTANT

CONSULTANT STAMP

#	DATE	ISSUES & REVISIONS	BY
	11/27/2017	DRC SUBMITTAL	NG
	02/09/2018	DRC SUBMITTAL	NG
	04/25/2018	DRC SUBMTTAL	NG



PROJECT TRUE NORTH DRAWN BY:

PROJECT NUMBER: SHEET ISSUE DATE: SHEET TITLE:

SITE PLAN

SHEET NUMBER









TEL 510.836.5400 URL lowneyarch.com 360 seventeenth street | suite 200 | oakland, california 94612

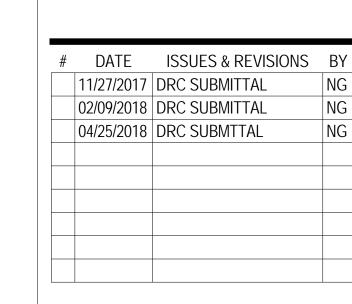
500 Kirkham

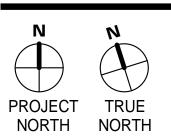
ARCHITECT

PROJECT NAME

CONSULTANT

CONSULTANT STAMP





DRAWN BY:

PROJECT NUMBER: SHEET ISSUE DATE: SHEET TITLE:

PUBLIC SPACE PRECEDENTS








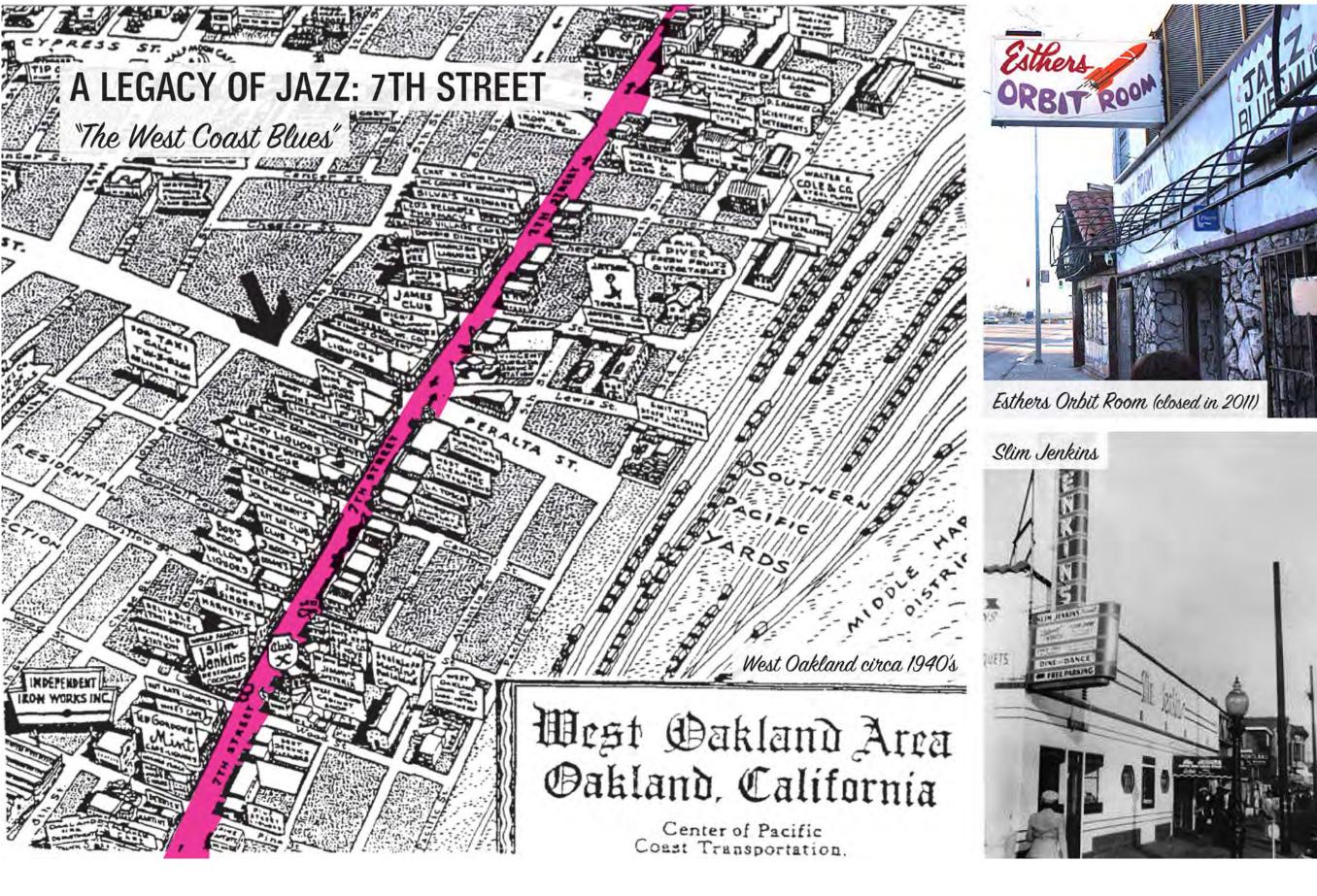


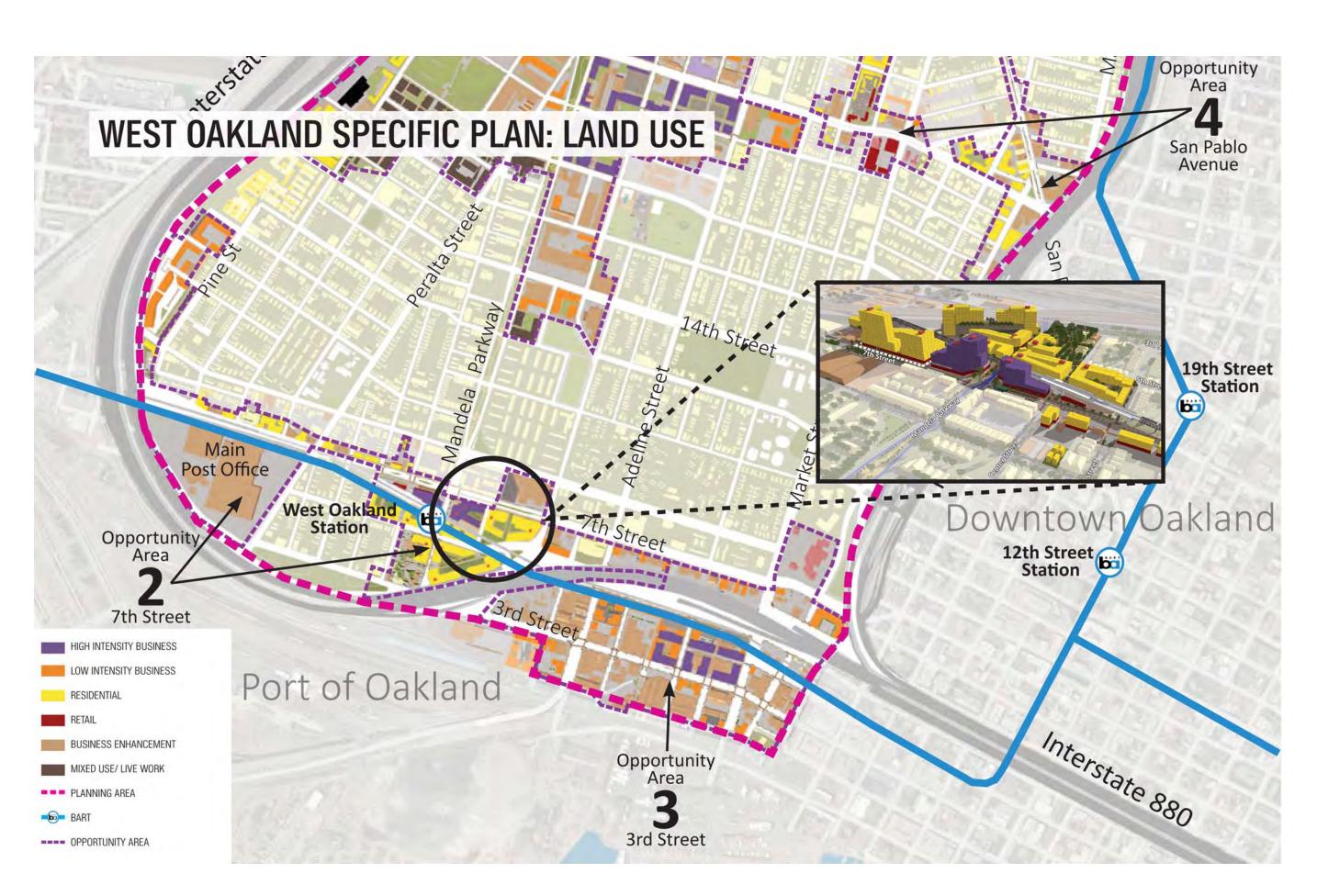
















TEL 510.836.5400 URL lowneyarch.com

PROJECT NAME

500 Kirkham

PANORAMIC INTERESTS

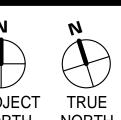
500 KIRKHAM ST, OAKLAND, CA

ARCHITECT

CONSULTANT

CONSULTANT STAMP

DATE ISSUES & REVISIONS BY
04/25/2018 DRC SUBMTTAL NG



PROJECT TRUE
NORTH NORTH
DRAWN BY:

DRAWN BY:
PROJECT NUMBER:
SHEET ISSUE DATE:

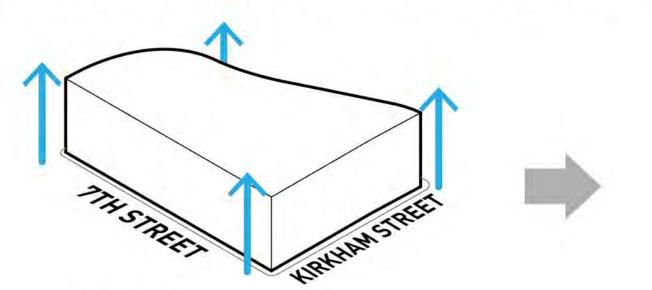
SHEET ISSUE DAT

CULTURAL FACTORS

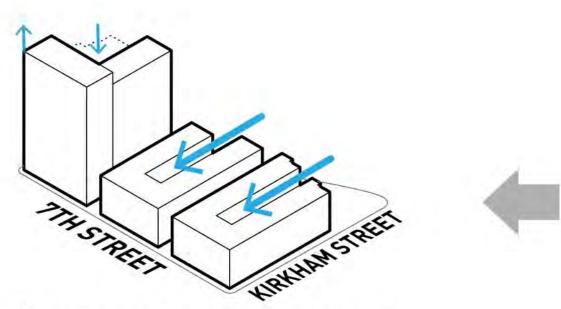
SHEET NUMBER

G0.10

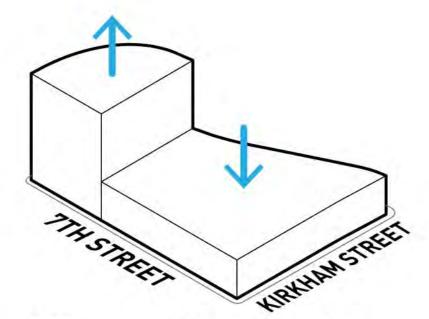




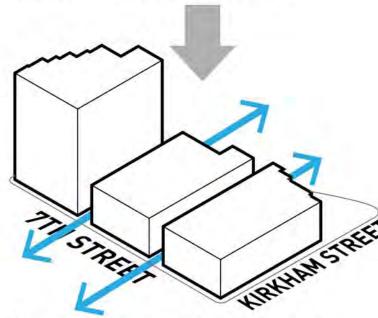
Massing envelope



Courtyards scooped out towards quieter 5th Street. Tower height modulated to create a more slender, linear form to reinforce role of 7th Street in West Oakland

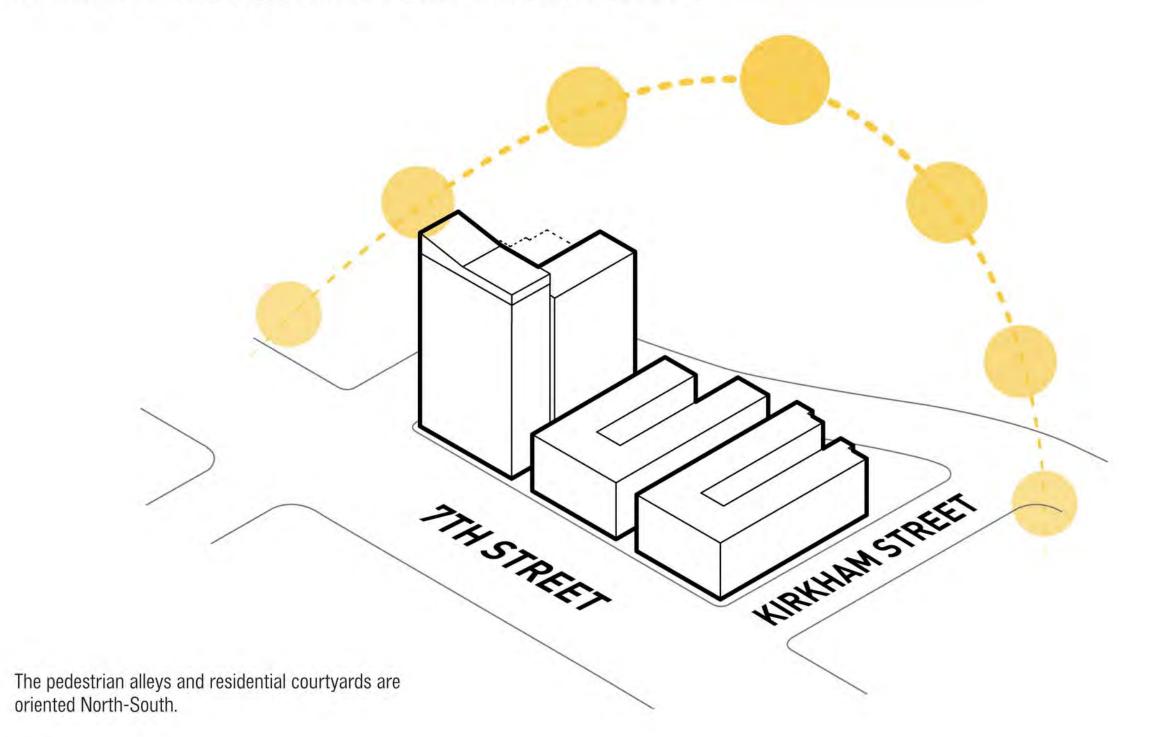


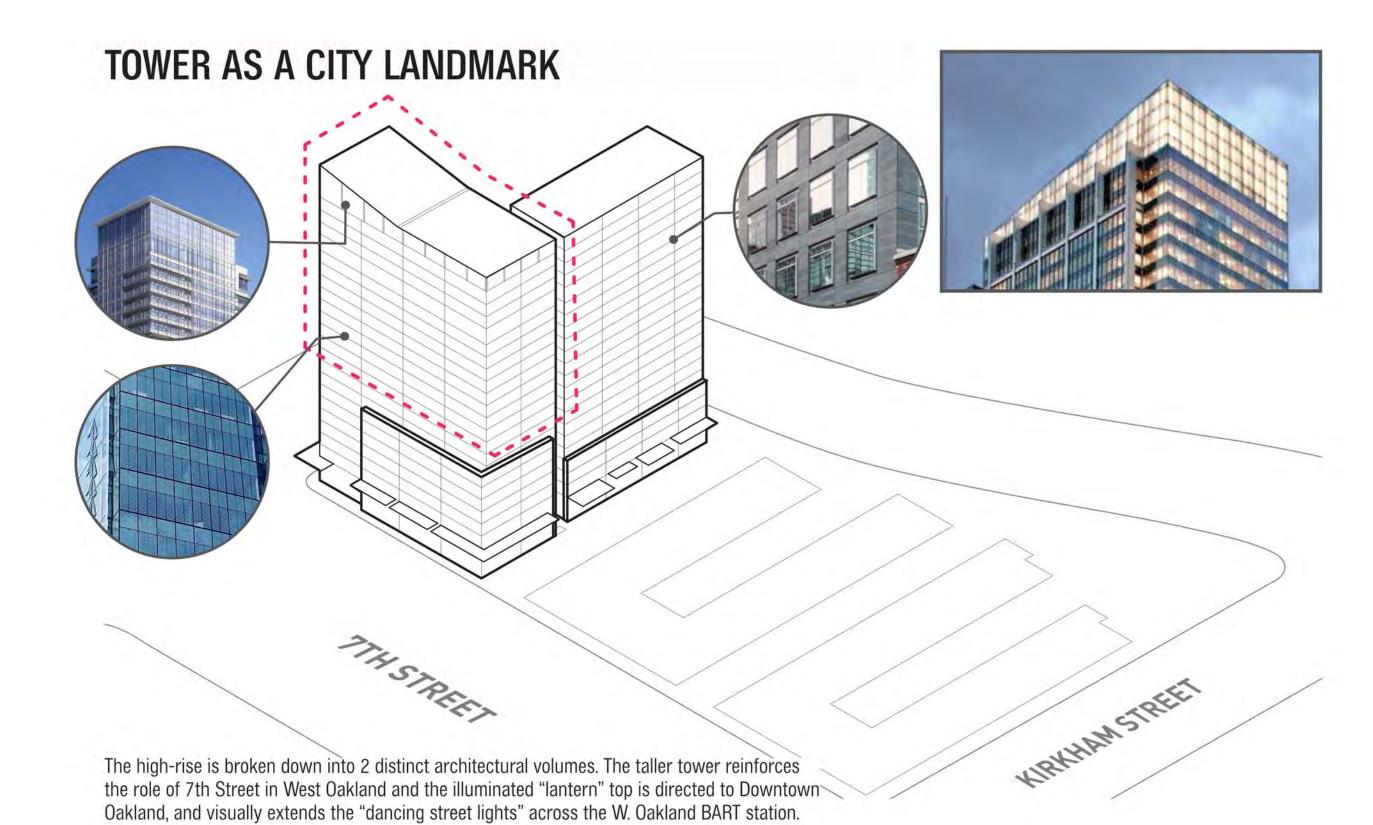
Building heights modulated to create taller landmark towards downtown Oakland

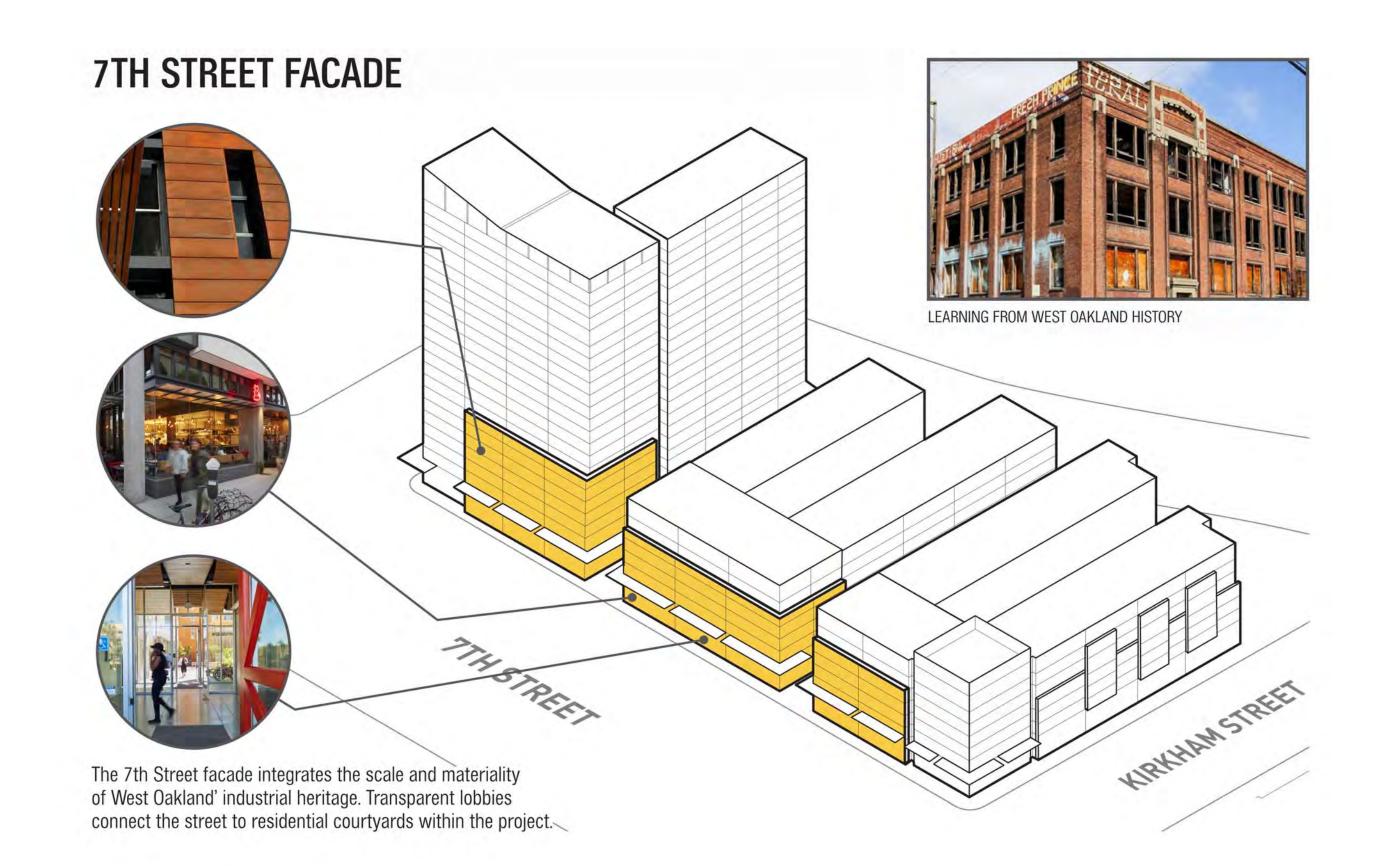


Open site with public pedestrian street in North - South orientation

MORPHOLOGY: CONTEXT RESPONSIVE FORM









TEL 510.836.5400 URL lowneyarch.com
360 seventeenth street | suite 200 | oakland, california 94612

PROJECT NAME

500 Kirkham

PANORAMIC INTERESTS

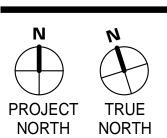
500 KIRKHAM ST, OAKLAND, CA

ARCHITECT

CONSULTANT

CONSULTANT STAMP

#	DATE	ISSUES & REVISIONS	BY
	04/25/2018	DRC SUBMTTAL	NG

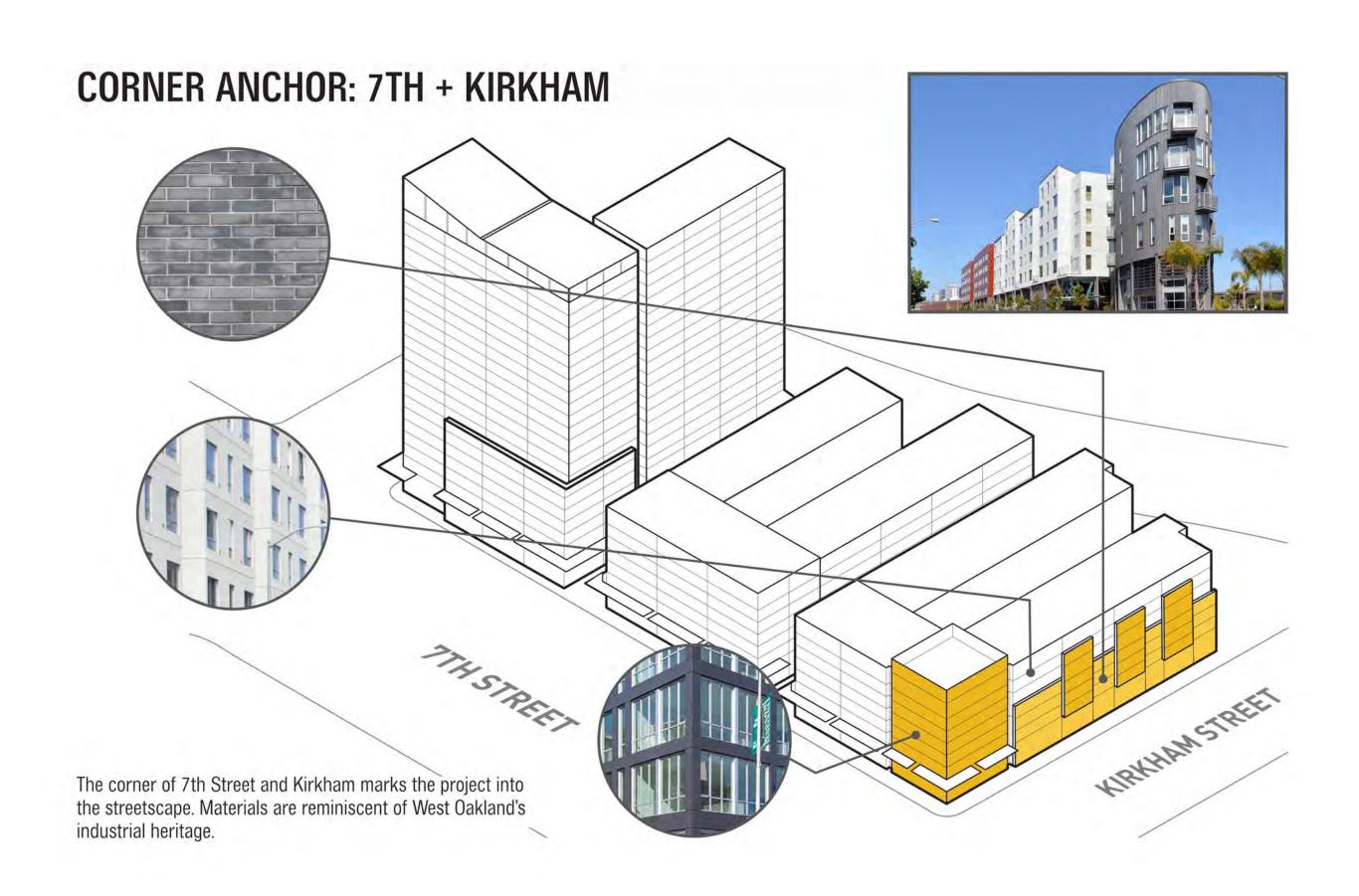


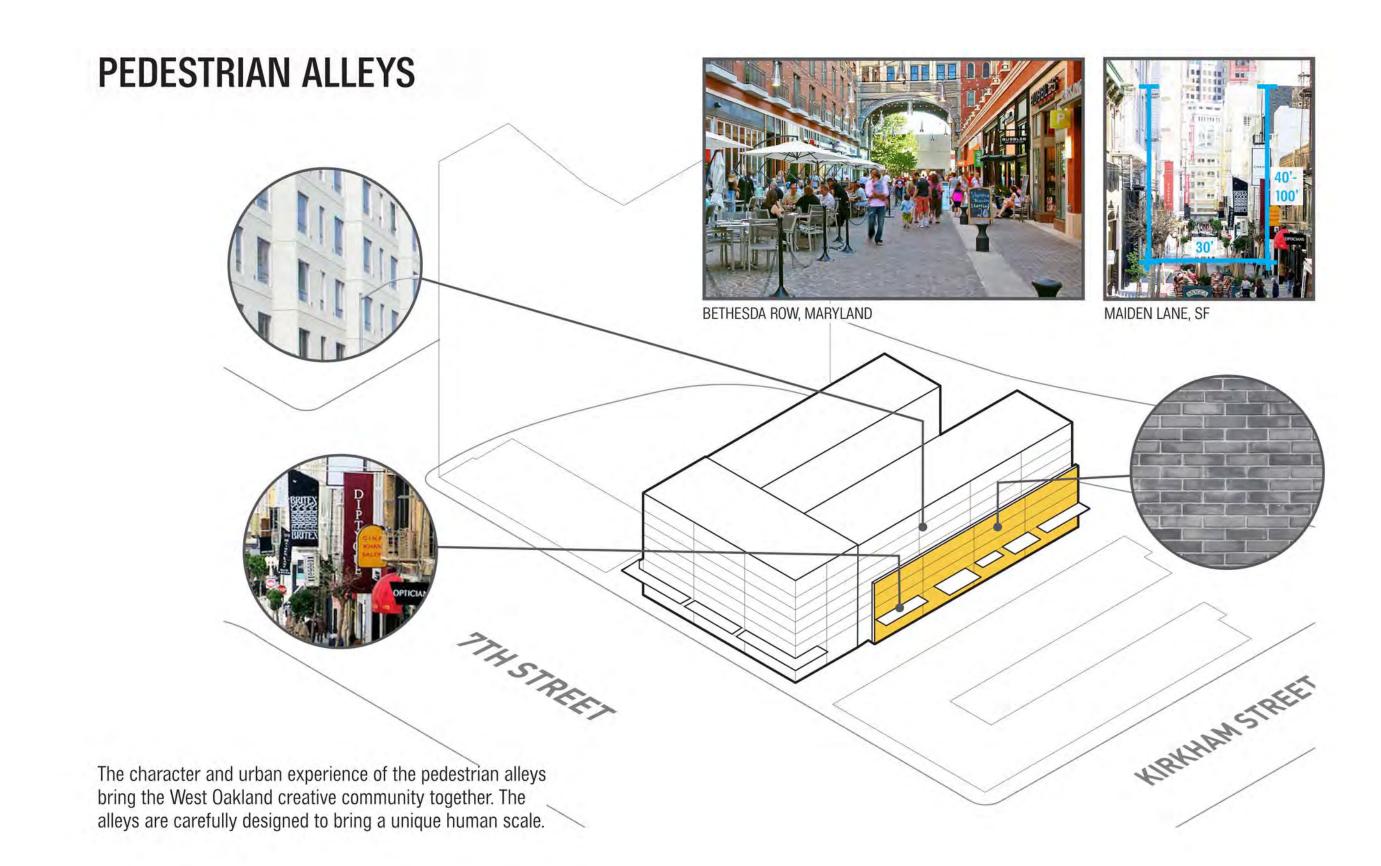
DRAWN BY: Aut
PROJECT NUMBER: 17SHEET ISSUE DATE: 04/11


FORM-MAKING CONSIDERATIONS

SHEET NUMBER

G0.1









TEL 510.836.5400 URL lowneyarch.com
360 seventeenth street | suite 200 | oakland, california 94612

PROJECT NAME

500 Kirkham

PANORAMIC INTERESTS

500 KIRKHAM ST, OAKLAND, CA

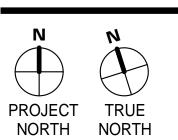
ARCHITECT

CONSULTANT

CONSULTANT STAMP

DATE ISSUES & REVISIONS BY

04/25/2018 DRC SUBMTTAL NG

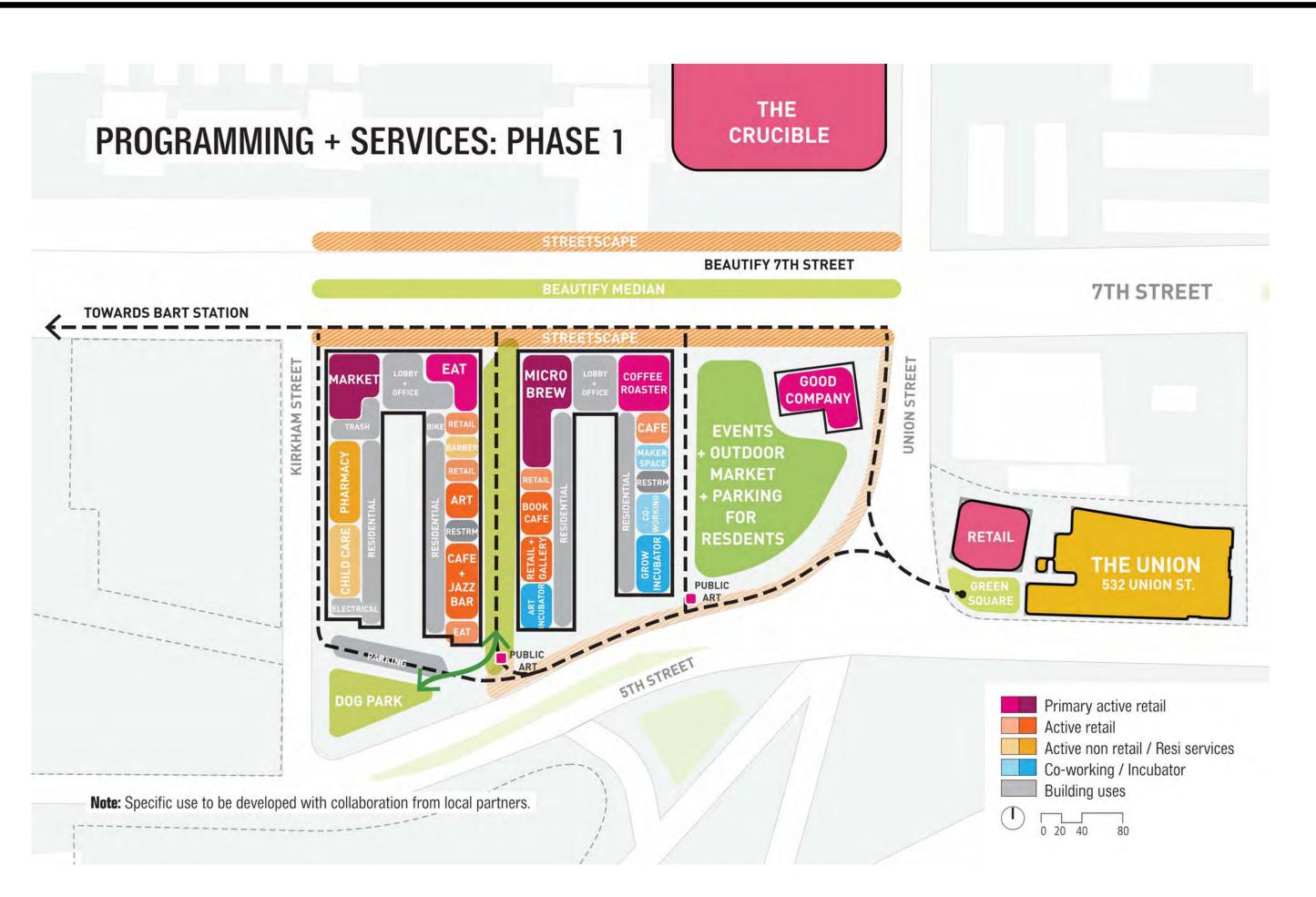


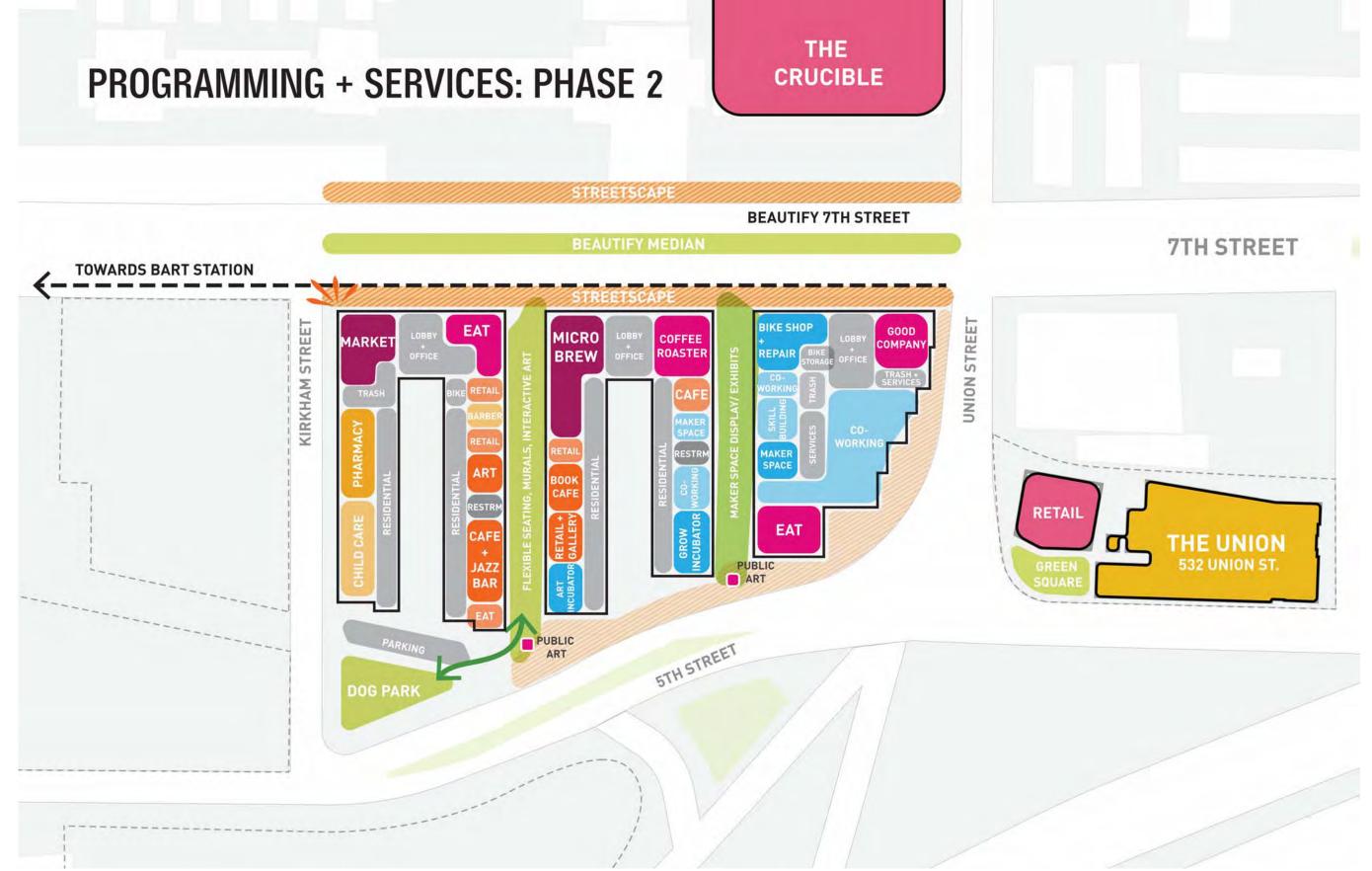
DRAWN BY: Author PROJECT NUMBER: 17-007 SHEET ISSUE DATE: 04/11/18

FORM-MAKING CONSIDERATIONS

SHEET NUMBER

GO.12







CONNECTION THROUGH LOBBY FROM COURTYARD TO 7TH STREET



PROJECT NAME

500 Kirkham

PANORAMIC INTERESTS

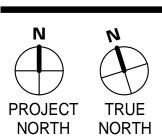
500 KIRKHAM ST, OAKLAND, CA

ARCHITECT

CONSULTANT

CONSULTANT STAMP

#	DATE	ISSUES & REVISIONS	ВҮ
	04/25/2018	DRC SUBMTTAL	NG



DRAWN BY:

PROJECT NUMBER:

SHEET ISSUE DATE:

04/11/
SHEET TITLE:

GROUND FLOOR PROGRAMMING

SHEET NUMBER

GO.13

FEEL + FUNCTION OF SPACE

Morning





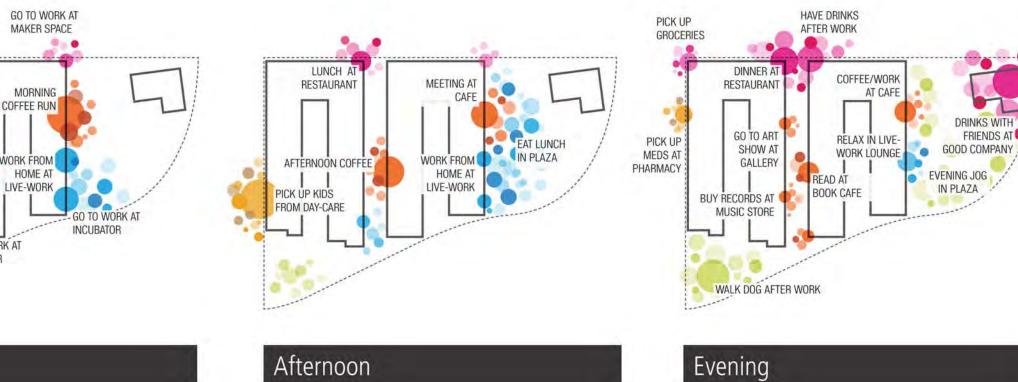


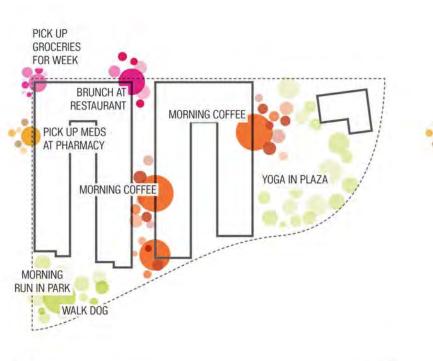
Morning

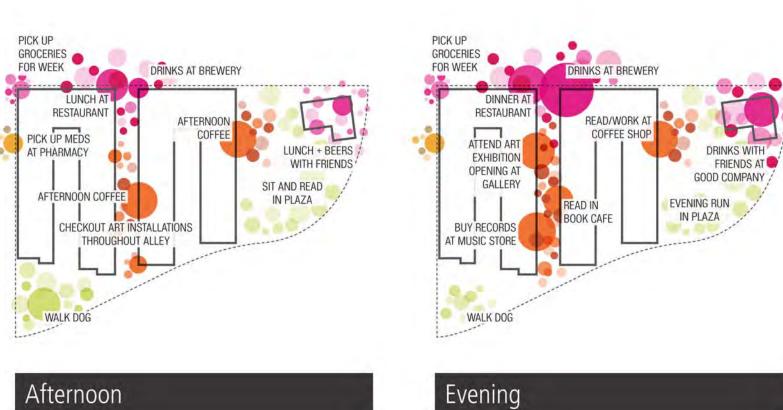










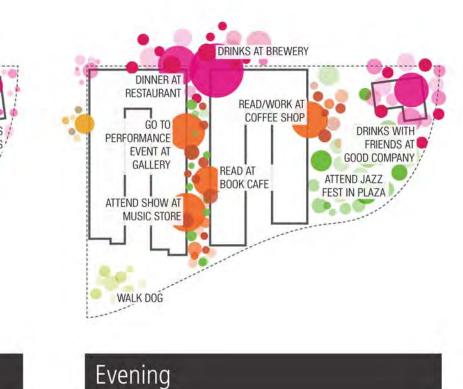


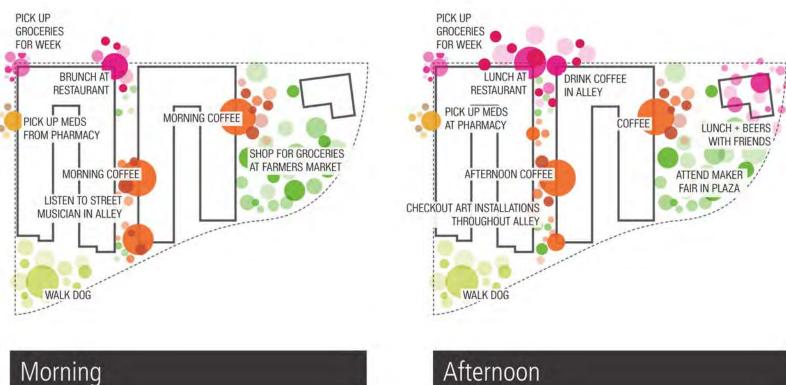












PROJECT TRUE NORTH

DATE ISSUES & REVISIONS BY

04/25/2018 DRC SUBMTTAL

DRAWN BY: PROJECT NUMBER: SHEET ISSUE DATE:

SHEET TITLE: GROUND FLOOR PROGRAMMING

lowney

TEL 510.836.5400 URL lowneyarch.com 360 seventeenth street | suite 200 | oakland, california 94612

500 Kirkham

PANORAMIC

INTERESTS

500 KIRKHAM ST, OAKLAND, CA

PROJECT NAME

ARCHITECT

CONSULTANT

CONSULTANT STAMP

SHEET NUMBER



PROJECT NAME

THE HUB

PANORAMIC **INTERESTS**

500 KIRKHAM ST, OAKLAND, CA

NOT FOR CONSTRUCTION



CONSULTANT STAMP

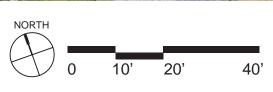
DATE ISSUES & REVISIONS BY

CW, BW, LE PROJECT NUMBER: SHEET ISSUE DATE: 04/11/18

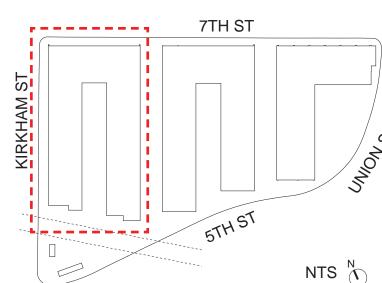
ILLUSTRATIVE SITE PLAN

SHEET NUMBER





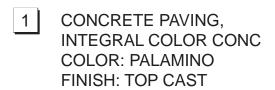
KEY PLAN



GENERAL NOTES:

- 1. DRIP IRRIGATION TO BE USED IN ALL LANDSCAPE AREAS 2. ALL PLANTING AREAS TO INCLUDE 3" LAYER OF 3/8" BLACK MINI-CHIP MULCH
- 3. MODIFICATIONS TO THE NORTH CURB LINE AND TRAVEL LANE WIDTH ON WESTBOUND 5TH STREET CONTINGENT UPON CITY OF OAKLAND AND CALTRANS APPROVALS, AND AGREEMENT BETWEEN THE AFOREMENTIONED PARTIES.

SITE LEGEND






- MODULAR CONC UNIT PAVERS, MANUF: BELGARD COLOR: CHAMPAGNE FINISH: GROUND FACE
- 4 SIDEWALK, CITY STANDARD CONC
- CONCRETE SITE WALL, COLOR: STANDARD CONC HEIGHT: VARIES, 20" MAX FINISH: MEDIUM SANDBLAST
- CATENARY LIGHTING
- **BIORETENTION BASIN** w/ METAL GRATE CROSSOVERS
- BIORETENTION BASIN w/ VEHICULAR METAL **GRATE LID**
- 9 OVERHEAD PERGOLA STRUCTURE
- CUSTOM SCULPTURAL OVERHEAD STRUCTURE
- 11 WOODEN BENCH SEATING
- SHARED STOOP GATHERING SPACE
- ENTRY PLAZA, VEHICULAR RATED FOR FIRE TRUCK ACCESS
- PLAZA
- TREE GRATE Betula jacquemontii
- STREETSCAPE PLANTING
- PLANTING AREA
- LAWN
- STREET TREE Pistacia chinensis
- STREET TREE Quercus Suber
- STREET TREE Ginko biloba 'Saratoga'
- ADA CURB RAMP
- DRIVE APRON
- BIKE RACK
- BART RAIL OVERHEAD
- 26 2' WIDE COURTESY STRIP
- 4' PASS THROUGH
- TOT LOT CHILDREN'S PLAY AREA
- ANGLED PARKING
- PARALLEL PARKING
- REMOVABLE BOLLARDS
- PREVIOUS CURB LOCATION
- PROPERTY LINE
- **GREEN ROOF**
- SECOND FLOOR OF ARCHITECTURE AS SHOWN
- ROOF OF ARCHITECTURE **AS SHOWN**

PLANT PALETTE





Betula jacquemontii Whitebarked Himalayan Birch




Polystichum munitum Western Sword Fern 5 Gal

SITE FURNISHING



OVERHEAD PERGOLA STRUCTURE



METAL GRATE CROSSOVER

STREETSCAPE PLANT PALETTE





Lomandra longifolia 'Breeze' 'Breeze' Dwarf Mat Rush 5 Gal



Quercus suber Cork Oak 36" Box





PAVING LAYOUT



BIORETENTION BASIN w/ METAL GRATE



TEL 510.836.5400 URL lowneyarch.com 360 seventeenth street | suite 200 | oakland, california 94612

PROJECT NAME

THE HUB

PANORAMIC **INTERESTS**

500 KIRKHAM ST, OAKLAND, CA

ARCHITECT

NOT FOR CONSTRUCTION



CONSULTANT STAMP

DATE ISSUES & REVISIONS BY

PROJECT TRUE NORTH NORTH

CW, BW, LE DRAWN BY: PROJECT NUMBER: SHEET ISSUE DATE: 04/11/18

SHEET TITLE: **BUILDING 1** COURTYARD

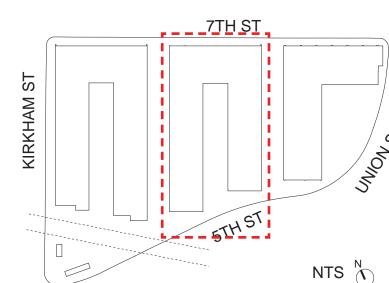
PLAN SHEET NUMBER

L2.00

17-004

5TH ST

KEY PLAN



GENERAL NOTES:

- 1. DRIP IRRIGATION TO BE USED IN ALL LANDSCAPE AREAS 2. ALL PLANTING AREAS TO INCLUDE 3" LAYER OF 3/8" BLACK MINI-CHIP MULCH
- 3. MODIFICATIONS TO THE NORTH CURB LINE AND TRAVEL LANE WIDTH ON WESTBOUND 5TH STREET CONTINGENT UPON CITY OF OAKLAND AND CALTRANS APPROVALS, AND AGREEMENT BETWEEN THE AFOREMENTIONED PARTIES.

SITE LEGEND







4 SIDEWALK, CITY STANDARD CONC

FINISH: GROUND FACE

- CONCRETE SITE WALL, **COLOR: STANDARD CONC** HEIGHT: VARIES, 20" MAX FINISH: MEDIUM SANDBLAST
- CATENARY LIGHTING
- 7 BIORETENTION BASIN w/ METAL GRATE CROSSOVERS
- BIORETENTION BASIN w/ VEHICULAR METAL **GRATE LID**
- 9 OVERHEAD PERGOLA STRUCTURE
- 10 CUSTOM SCULPTURAL OVERHEAD STRUCTURE
- 11 WOODEN BENCH SEATING
- SHARED STOOP GATHERING SPACE
- 13 ENTRY PLAZA, VEHICULAR RATED FOR FIRE TRUCK ACCESS
- PLAZA
- TREE GRATE Betula jacquemontii
- 16 STREETSCAPE PLANTING
- PLANTING AREA
- STREET TREE Pistacia chinensis
- STREET TREE Quercus Suber
- STREET TREE Ginko biloba 'Saratoga'
- ADA CURB RAMP
- DRIVE APRON
- **BIKE RACK**
- BART RAIL OVERHEAD
- 2' WIDE COURTESY
- 4' PASS THROUGH
 - TOT LOT CHILDREN'S PLAY AREA
- ANGLED PARKING
- PARALLEL PARKING
- REMOVABLE BOLLARDS
- PREVIOUS CURB LOCATION
- PROPERTY LINE
- **GREEN ROOF**
- SECOND FLOOR OF ARCHITECTURE AS SHOWN
- ROOF OF ARCHITECTURE **AS SHOWN**

PLANT PALETTE



Betula jacquemontii Whitebarked Himalayan Birch



Lomandra longifolia 'Breeze' 'Breeze' Dwarf Mat Rush

SITE FURNISHING



OVERHEAD PERGOLA STRUCTURE



PLANTING IN BIORETENTION BASIN



Polystichum munitum Western Sword Fern



Chondropetalum tectorum Cape Rush 5 Gal



PAVING LAYOUT



BIORETENTION BASIN w/ METAL GRATE



TEL 510.836.5400 URL lowneyarch.com 360 seventeenth street | suite 200 | oakland, california 94612

PROJECT NAME

THE HUB

PANORAMIC **INTERESTS**

500 KIRKHAM ST, OAKLAND, CA

ARCHITECT

NOT FOR CONSTRUCTION



CONSULTANT STAMP

DATE ISSUES & REVISIONS BY



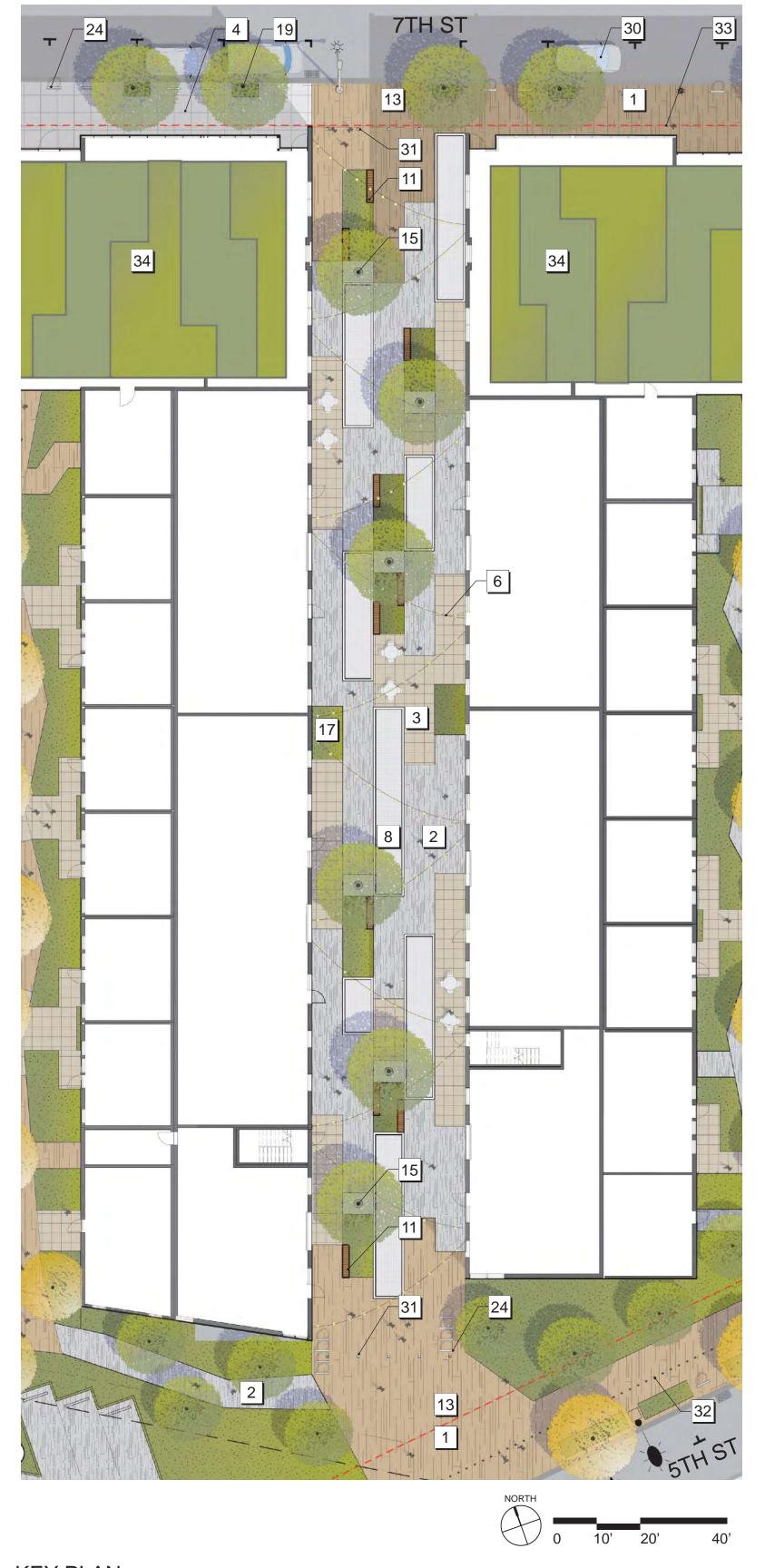
NORTH NORTH DRAWN BY:

CW, BW, LE PROJECT NUMBER: SHEET ISSUE DATE: 04/11/18 SHEET TITLE:

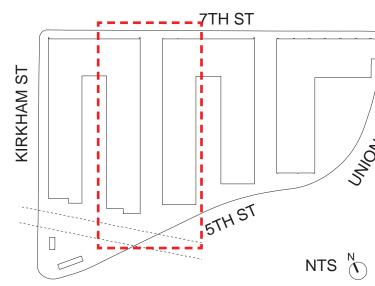
17-004

BUILDING 2 COURTYARD PLAN

SHEET NUMBER



KEY PLAN



GENERAL NOTES:


- 1. DRIP IRRIGATION TO BE USED IN ALL LANDSCAPE AREAS 2. ALL PLANTING AREAS TO INCLUDE 3" LAYER OF 3/8" BLACK MINI-CHIP MULCH
- 3. MODIFICATIONS TO THE NORTH CURB LINE AND TRAVEL LANE WIDTH ON WESTBOUND 5TH STREET CONTINGENT UPON CITY OF OAKLAND AND CALTRANS APPROVALS, AND AGREEMENT BETWEEN THE AFOREMENTIONED PARTIES.

SITE LEGEND

- CONCRETE PAVING, INTEGRAL COLOR CONC COLOR: PALAMINO FINISH: TOP CAST
- CONCRETE PAVING, INTEGRAL COLOR CONC COLOR: SILVERSMOKE FINISH: TOP CAST
- MODULAR CONC UNIT PAVERS, MANUF: BELGARD COLOR: CHAMPAGNE FINISH: GROUND FACE
- SIDEWALK, CITY STANDARD CONC
- CONCRETE SITE WALL, COLOR: STANDARD CONC HEIGHT: VARIES, 20" MAX FINISH: MEDIUM SANDBLAST
- CATENARY LIGHTING
- **BIORETENTION BASIN** w/ METAL GRATE CROSSOVERS
- **BIORETENTION BASIN** w/ VEHICULAR METAL **GRATE LID**
- 9 OVERHEAD PERGOLA STRUCTURE
- CUSTOM SCULPTURAL OVERHEAD STRUCTURE
- 11 WOODEN BENCH SEATING
- SHARED STOOP GATHERING SPACE
- ENTRY PLAZA, VEHICULAR RATED FOR FIRE TRUCK ACCESS
- PLAZA
- Betula jacquemontii
- 16 STREETSCAPE PLANTING
- PLANTING AREA
- STREET TREE Pistacia chinensis
- STREET TREE Quercus Suber
- STREET TREE Ginko biloba 'Saratoga'
- ADA CURB RAMP
- DRIVE APRON
- BIKE RACK
- BART RAIL OVERHEAD
- 2' WIDE COURTESY
- 4' PASS THROUGH
- TOT LOT CHILDREN'S PLAY AREA
- ANGLED PARKING
- PARALLEL PARKING
- REMOVABLE BOLLARDS
- PREVIOUS CURB LOCATION
- PROPERTY LINE
- **GREEN ROOF**
- SECOND FLOOR OF ARCHITECTURE AS SHOWN
- ROOF OF ARCHITECTURE AS SHOWN

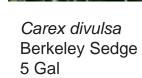
PLANT PALETTE






Platanus acerfolia 'Bloodgood' London Plane Tree 36" Box





SITE FURNISHING



FLEXIBLE SEATING AT TREE GRATE



Phormium tenax Flax 5 Gal



Podocarpus henkelii Long Leafed Yellow-wood 15 Gal





METAL GRATE LID AT BIORETENTION BASIN



TREE GRATE



TEL 510.836.5400 URL lowneyarch.com 360 seventeenth street | suite 200 | oakland, california 94612

PROJECT NAME

THE HUB

PANORAMIC **INTERESTS**

500 KIRKHAM ST, OAKLAND, CA

ARCHITECT

NOT FOR CONSTRUCTION



CONSULTANT STAMP

DATE ISSUES & REVISIONS BY

PROJECT TRUE

NORTH NORTH DRAWN BY:

PROJECT NUMBER: SHEET ISSUE DATE: SHEET TITLE:

> COMMUNITY GATHERING SPACE 1 PLAN

SHEET NUMBER

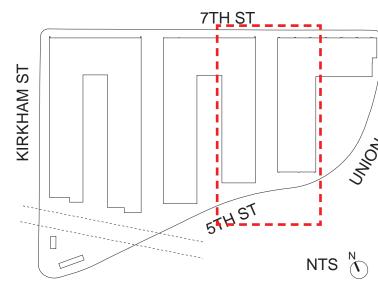
L3.00

CW, BW, LE

17-004

7TH ST 34

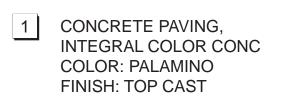
KEY PLAN



GENERAL NOTES:

- 1. DRIP IRRIGATION TO BE USED IN ALL LANDSCAPE AREAS 2. ALL PLANTING AREAS TO INCLUDE 3" LAYER OF 3/8" **BLACK MINI-CHIP MULCH**
- 3. MODIFICATIONS TO THE NORTH CURB LINE AND TRAVEL LANE WIDTH ON WESTBOUND 5TH STREET CONTINGENT UPON CITY OF OAKLAND AND CALTRANS APPROVALS, AND AGREEMENT BETWEEN THE AFOREMENTIONED PARTIES.

SITE LEGEND





- MODULAR CONC UNIT PAVERS, MANUF: BELGARD COLOR: CHAMPAGNE FINISH: GROUND FACE
- SIDEWALK, CITY STANDARD CONC
- CONCRETE SITE WALL, COLOR: STANDARD CONC HEIGHT: VARIES, 20" MAX FINISH: MEDIUM SANDBLAST
- CATENARY LIGHTING
- **BIORETENTION BASIN** w/ METAL GRATE CROSSOVERS
- **BIORETENTION BASIN** w/ VEHICULAR METAL **GRATE LID**
- 9 OVERHEAD PERGOLA STRUCTURE
- CUSTOM SCULPTURAL OVERHEAD STRUCTURE
- 11 WOODEN BENCH SEATING
- SHARED STOOP GATHERING SPACE
- 13 ENTRY PLAZA, VEHICULAR RATED FOR FIRE TRUCK ACCESS
- 14 PLAZA
- 15 TREE GRATE Betula jacquemontii
- 16 STREETSCAPE PLANTING
- PLANTING AREA
- 19 STREET TREE Pistacia chinensis
- 20 STREET TREE Quercus Suber
- STREET TREE Ginko biloba 'Saratoga'
- ADA CURB RAMP
- DRIVE APRON
- **BIKE RACK**
- BART RAIL OVERHEAD
- 2' WIDE COURTESY STRIP
- 4' PASS THROUGH
- TOT LOT CHILDREN'S PLAY AREA
- ANGLED PARKING
- PARALLEL PARKING
- REMOVABLE BOLLARDS
- PREVIOUS CURB LOCATION
- PROPERTY LINE
- **GREEN ROOF**
- SECOND FLOOR OF ARCHITECTURE AS SHOWN
- ROOF OF ARCHITECTURE **AS SHOWN**

PLANT PALETTE



Platanus acerfolia 'Bloodgood' London Plane Tree



Carex divulsa Berkeley Sedge 5 Gal

SITE FURNISHING



WOODEN BENCH SEATING




TREE GRATE



Phormium tenax Flax 5 Gal



Podocarpus henkelii Long Leafed Yellow-wood 15 Gal





COMMUNITY GATHERING SPACE



TEL 510.836.5400 URL lowneyarch.com 360 seventeenth street | suite 200 | oakland, california 94612

PROJECT NAME

THE HUB

PANORAMIC **INTERESTS**

500 KIRKHAM ST, OAKLAND, CA

ARCHITECT

NOT FOR CONSTRUCTION



CONSULTANT STAMP

DATE ISSUES & REVISIONS BY

PROJECT TRUE NORTH NORTH

DRAWN BY: PROJECT NUMBER: SHEET ISSUE DATE:

SHEET TITLE: COMMUNITY GATHERING SPACE 2 PLAN

SHEET NUMBER

L3.01

CW, BW, LE

17-004

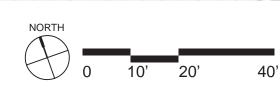


NTS N

- 2 11' WIDE SIDEWALK 3 4' WIDE STREETSCAPE PLANTING BUFFER
- 4 5'-6" WIDE STREETSCAPE PLANTING BUFFER

1 9' WIDE SIDEWALK

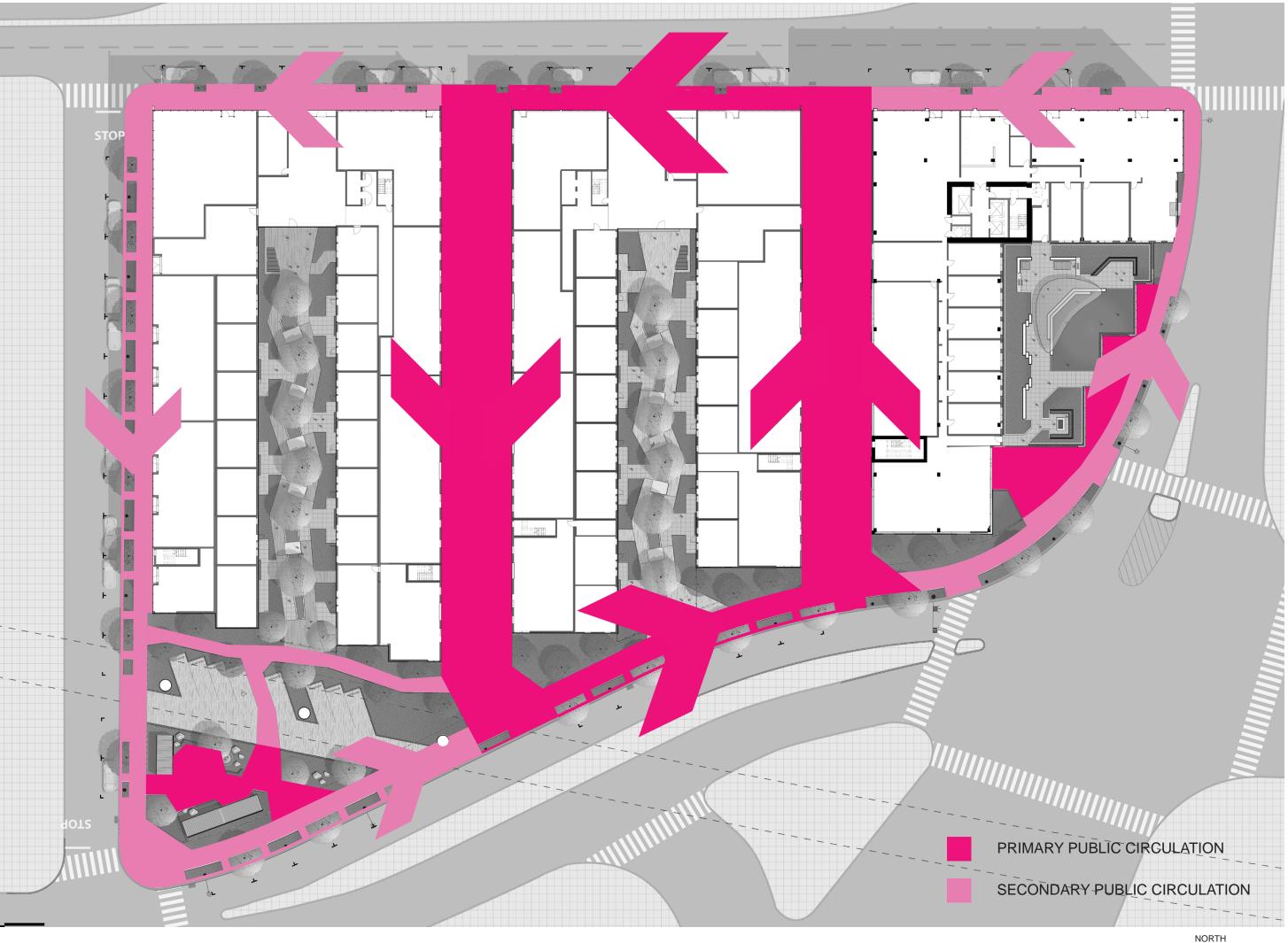
- 5 PREVIOUS CURB LOCATION
- 6 PROPERTY LINE



GENERAL NOTES:

- 1. DRIP IRRIGATION TO BE USED IN ALL LANDSCAPE AREAS 2. ALL PLANTING AREAS TO INCLUDE 3" LAYER OF 3/8" BLACK MINI-CHIP MULCH
- 3. MODIFICATIONS TO THE NORTH CURB LINE AND TRAVEL LANE WIDTH ON WESTBOUND 5TH STREET CONTINGENT UPON CITY OF OAKLAND AND CALTRANS APPROVALS, AND AGREEMENT BETWEEN THE AFOREMENTIONED PARTIES.

PUBLIC OPEN SPACE CONNECTION DIAGRAM



PUBLIC OPEN SPACE PRECEDENTS



LINDEN ALLEY



ANNIE STREET PLAZA



100 HOOPER



UNION SQUARE - WINTER WALK SF



TEL 510.836.5400 URL lowneyarch.com 360 seventeenth street | suite 200 | oakland, california 94612

PROJECT NAME

THE HUB

PANORAMIC **INTERESTS**


500 KIRKHAM ST, OAKLAND, CA

ARCHITECT

NOT FOR CONSTRUCTION



CONSULTANT STAMP



PROJECT TRUE NORTH NORTH

DRAWN BY: PROJECT NUMBER: SHEET ISSUE DATE:

SHEET TITLE: COMMUNITY

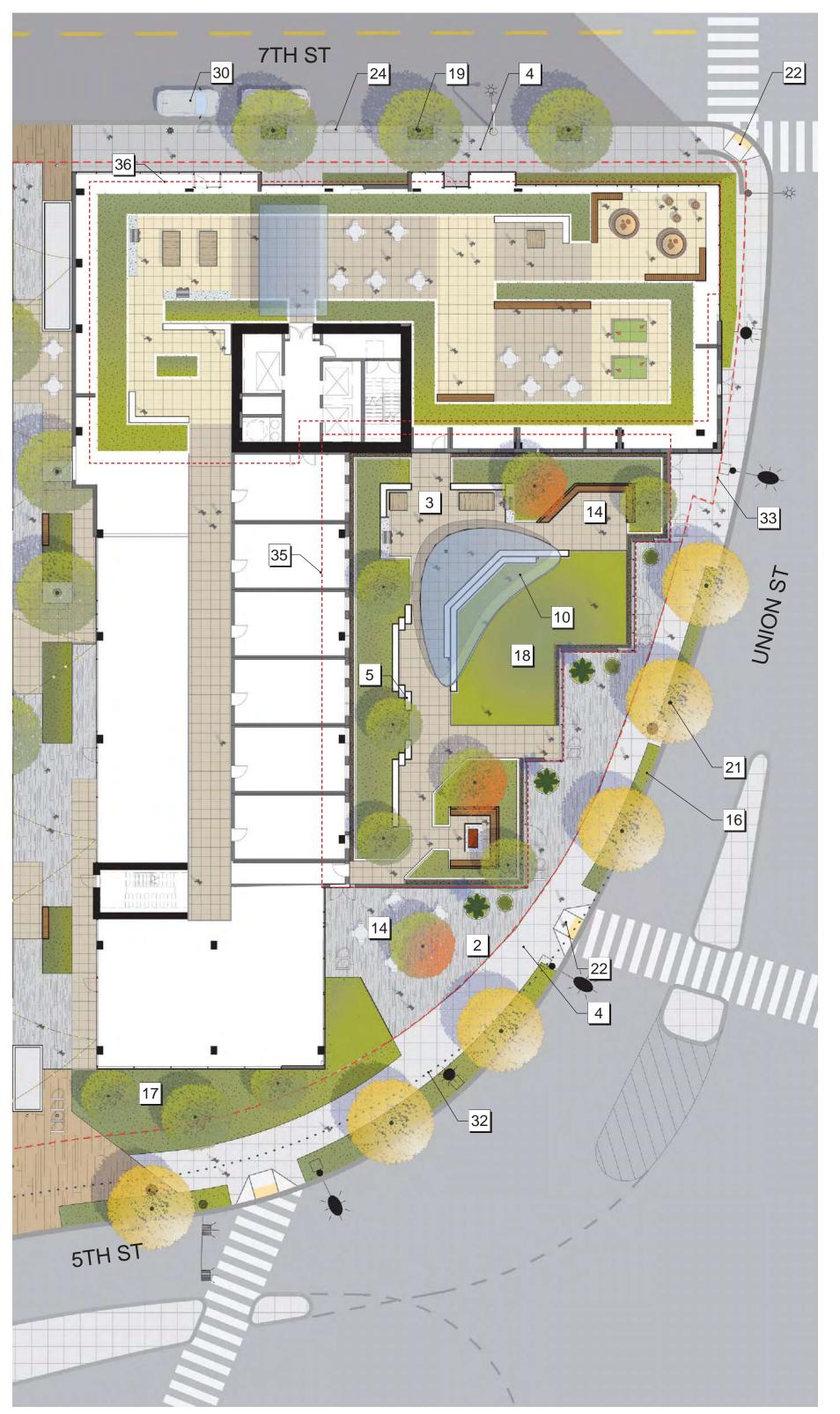
GATHERING SPACE 1 & 2

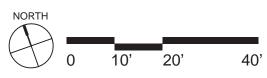
SHEET NUMBER

L3.02

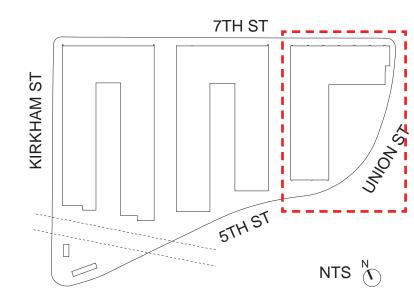
CW, BW, LE

17-004





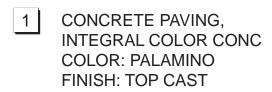
KEY PLAN



GENERAL NOTES:

- DRIP IRRIGATION TO BE USED IN ALL LANDSCAPE AREAS
 ALL PLANTING AREAS TO INCLUDE 3" LAYER OF 3/8" BLACK MINI-CHIP MULCH
- 3. MODIFICATIONS TO THE NORTH CURB LINE AND TRAVEL LANE WIDTH ON WESTBOUND 5TH STREET CONTINGENT UPON CITY OF OAKLAND AND CALTRANS APPROVALS, AND AGREEMENT BETWEEN THE AFOREMENTIONED PARTIES.

SITE LEGEND



2 CONCRETE PAVING, INTEGRAL COLOR CONC COLOR: SILVERSMOKE FINISH: TOP CAST

3 MODULAR CONC UNIT PAVERS, MANUF: BELGARD COLOR: CHAMPAGNE FINISH: GROUND FACE

4 SIDEWALK, CITY STANDARD CONC

5 CONCRETE SITE WALL, COLOR: STANDARD CONC HEIGHT: VARIES, 20" MAX FINISH: MEDIUM SANDBLAST

6 CATENARY LIGHTING

7 BIORETENTION BASIN w/ METAL GRATE CROSSOVERS

8 BIORETENTION BASIN w/ VEHICULAR METAL GRATE LID

9 OVERHEAD PERGOLA STRUCTURE

10 CUSTOM SCULPTURAL OVERHEAD STRUCTURE

11 WOODEN BENCH SEATING

12 SHARED STOOP GATHERING SPACE

ENTRY PLAZA,
VEHICULAR RATED FOR
FIRE TRUCK ACCESS

14 PLAZA

TREE GRATE
Betula jacquemontii

16 STREETSCAPE PLANTING

17 PLANTING AREA

18 LAW

19 STREET TREE

Pistacia chinensis

20 STREET TREE Quercus Suber

21 STREET TREE
Ginko biloba 'Saratoga'

22 ADA CURB RAMP

23 DRIVE APRON

24 BIKE RACK

25 BART RAIL OVERHEAD

26 2' WIDE COURTESY STRIP

27 4' PASS THROUGH

8 TOT LOT - CHILDREN'S PLAY AREA

29 ANGLED PARKING

30 PARALLEL PARKING

REMOVABLE BOLLARDS
PREVIOUS CURB

33 PROPERTY LINE

LOCATION


34 GREEN ROOF

35 SECOND FLOOR OF ARCHITECTURE AS SHOWN

ROOF OF ARCHITECTURE AS SHOWN


PLANT PALETTE





Quercus suber Cork Oak 36" Box






Adenanthos sericeus Coastal Wolly Bush 15 Gal

SITE FURNISHING



SEMI-PRIVATE COURTYARD



CONCRETE SEATWALL

STREETSCAPE PLANT PALETTE



Dietes grandiflora
Fortnight Lily
5 Gal



Ginko biloba 'Saratoga' Maidne Hair tree 36" Box



OUTDOOR LAWN



SCULPTURAL OVERHEAD

lowney

TEL 510.836.5400 URL lowneyarch.com 360 seventeenth street | Suite 200 | Oakland, california 94612

PROJECT NAME

THE HUB

PANORAMIC INTERESTS

500 KIRKHAM ST, OAKLAND, CA

ARCHITECT

NOT FOR CONSTRUCTION



CONSULTANT STAMP

DATE ISSUES & REVISIONS BY

PROJECT TRUE NORTH

DRAWN BY:
PROJECT NUMBER:
SHEET ISSUE DATE:

BUILDING 3
OPEN SPACE
PLAN

SHEET NUMBER

L4.00

CW, BW, LE

17-004



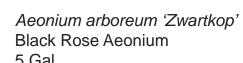
SITE LEGEND

- CONCRETE PAVING, INTEGRAL COLOR CONC COLOR: PALAMINO FINISH: TOP CAST
- CONCRETE PAVING, INTEGRAL COLOR CONC COLOR: SILVERSMOKE FINISH: TOP CAST
- MODULAR CONC UNIT PAVERS, MANUF: BELGARD COLOR: CHAMPAGNE FINISH: GROUND FACE
- 4 SIDEWALK, CITY STANDARD CONC
- 5 CONCRETE SITE WALL, **COLOR: STANDARD CONC** HEIGHT: VARIES, 20" MAX FINISH: MEDIUM SANDBLAST
- CATENARY LIGHTING
- **BIORETENTION BASIN** w/ METAL GRATE CROSSOVERS
- 8 BIORETENTION BASIN w/ VEHICULAR METAL **GRATE LID**
- 9 OVERHEAD PERGOLA STRUCTURE
- 10 CUSTOM SCULPTURAL OVERHEAD STRUCTURE
- 11 WOODEN BENCH SEATING
- 12 SHARED STOOP **GATHERING SPACE**
- 13 ENTRY PLAZA, VEHICULAR RATED FOR FIRE TRUCK ACCESS
- 14 PLAZA
- 15 TREE GRATE Betula jacquemontii
- 16 STREETSCAPE PLANTING
- 17 PLANTING AREA
- 19 STREET TREE Pistacia chinensis
- 20 STREET TREE Quercus Suber
- 21 STREET TREE Ginko biloba 'Saratoga'
- ADA CURB RAMP
- DRIVE APRON
- 24 BIKE RACK
- BART RAIL OVERHEAD
- 26 2' WIDE COURTESY STRIP
- 4' PASS THROUGH
- 28 TOT LOT CHILDREN'S PLAY AREA
- ANGLED PARKING
- PARALLEL PARKING
- REMOVABLE BOLLARDS
 - PREVIOUS CURB LOCATION
- PROPERTY LINE
- **GREEN ROOF**
- SECOND FLOOR OF ARCHITECTURE AS SHOWN
- ROOF OF ARCHITECTURE AS SHOWN









5 Gal

SITE FURNISHING



TOT LOT - CHILDREN'S PLAY AREA



UNDERPASS PROGRAMMING



Agave Attenuata 'Nova' Fox Tail Agave



Kalanchoe thrysiflora Paddle Plant 5 Gal





TOT LOT - CHILDREN'S PLAY AREA



UNDERPASS ART



TEL 510.836.5400 URL lowneyarch.com 360 seventeenth street | suite 200 | oakland, california 94612

PROJECT NAME

THE HUB

PANORAMIC **INTERESTS**

500 KIRKHAM ST, OAKLAND, CA

ARCHITECT

NOT FOR CONSTRUCTION



CONSULTANT STAMP

DATE ISSUES & REVISIONS BY

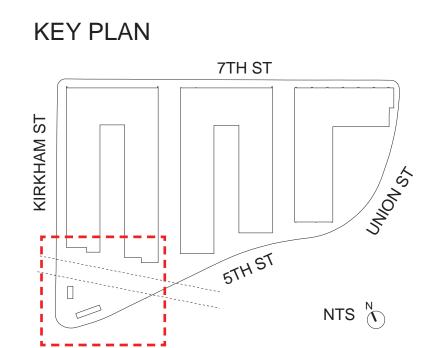
PROJECT TRUE NORTH NORTH DRAWN BY:

CW, BW, LE 17-004 PROJECT NUMBER: SHEET ISSUE DATE: 04/11/18 SHEET TITLE:

PUBLIC OPEN SPACE & CHILDREN'S PLAY AREA PLAN

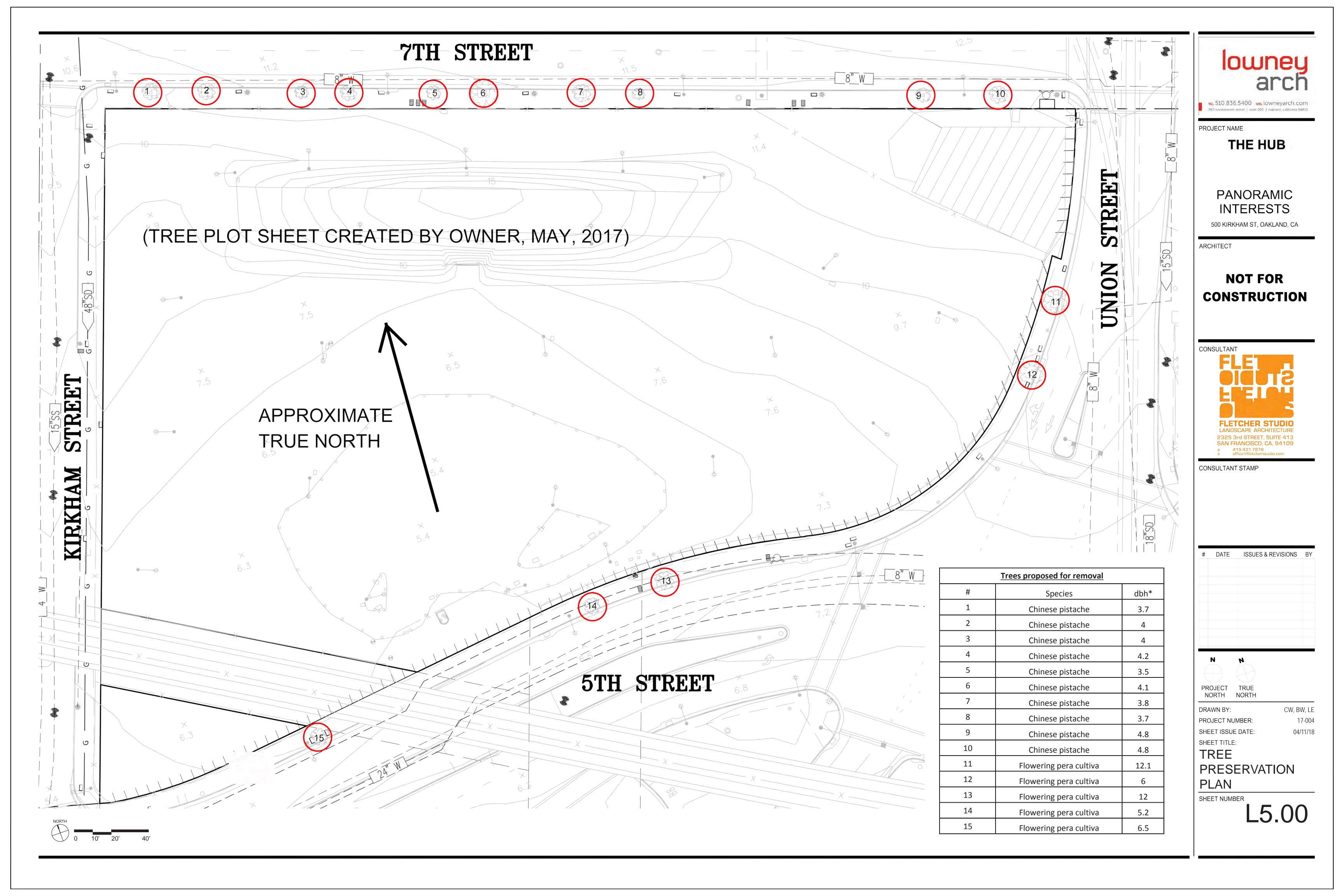
SHEET NUMBER

L4.01



GENERAL NOTES:

- 1. DRIP IRRIGATION TO BE USED IN ALL LANDSCAPE AREAS 2. ALL PLANTING AREAS TO INCLUDE 3" LAYER OF 3/8" BLACK MINI-CHIP MULCH
- 3. MODIFICATIONS TO THE NORTH CURB LINE AND TRAVEL LANE WIDTH ON WESTBOUND 5TH STREET CONTINGENT UPON CITY OF OAKLAND AND CALTRANS APPROVALS, AND AGREEMENT BETWEEN THE AFOREMENTIONED PARTIES.





TEL 510.836.5400 URL lowneyarch.com 50 seventeenth street | suite 200 | oakland, california 94612

PROJECT NAME

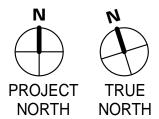
500 Kirkham

PANORAMIC **INTERESTS**

500 KIRKHAM ST, OAKLAND, CA

CONSULTANT STAMP

#	DATE	ISSUES & REVISIONS	BY
	11/27/2017	DRC SUBMITTAL	NG
	02/09/2018	DRC SUBMITTAL	NG
	04/25/2018	DRC SUBMTTAL	NG



DRAWN BY: PROJECT NUMBER: SHEET ISSUE DATE:

SHEET TITLE:

OVERALL GROUND FLOOR PLAN

SHEET NUMBER



lowney

TEL 510.836.5400 URL lowneyarch.com 360 seventeenth street | suite 200 | oakland, california 94612

PROJECT NAME

PANORAMIC **INTERESTS**

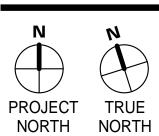
500 Kirkham

500 KIRKHAM ST, OAKLAND, CA

CONSULTANT

CONSULTANT STAMP

DATE ISSUES & REVISIONS BY 11/27/2017 DRC SUBMITTAL 02/09/2018 DRC SUBMITTAL 04/25/2018 DRC SUBMTTAL



DRAWN BY:

PROJECT NUMBER:

SHEET ISSUE DATE: SHEET TITLE:

BLDG 1 LEVELS 1 & M FLOOR **PLANS**

SHEET NUMBER